CEMETERY GRAVE RELOCATION

Come discover how the KYTC brings acknowledgement back to generations once forgotten through a respectful grave relocation process. In this presentation, you will see a Lewis County cemetery rescued from a cattle pasture and given back the recognition it deserves.

"Cemeteries tell stories about a community – its past, its people and perhaps its values. But they also tell us about the present the desire to preserve, remember and interpret that past often in the wake of immense challenges."

- Aaron Shapiro

HOW WE GOT WHERE WE ARE TODAY

The timeline of the Arnold and Power Cemetery

July 5, 1837 – the death and interment of Joseph Power 1852 – the death and interment of Mary Power

1850 – the death and interment of Nancy Arnold

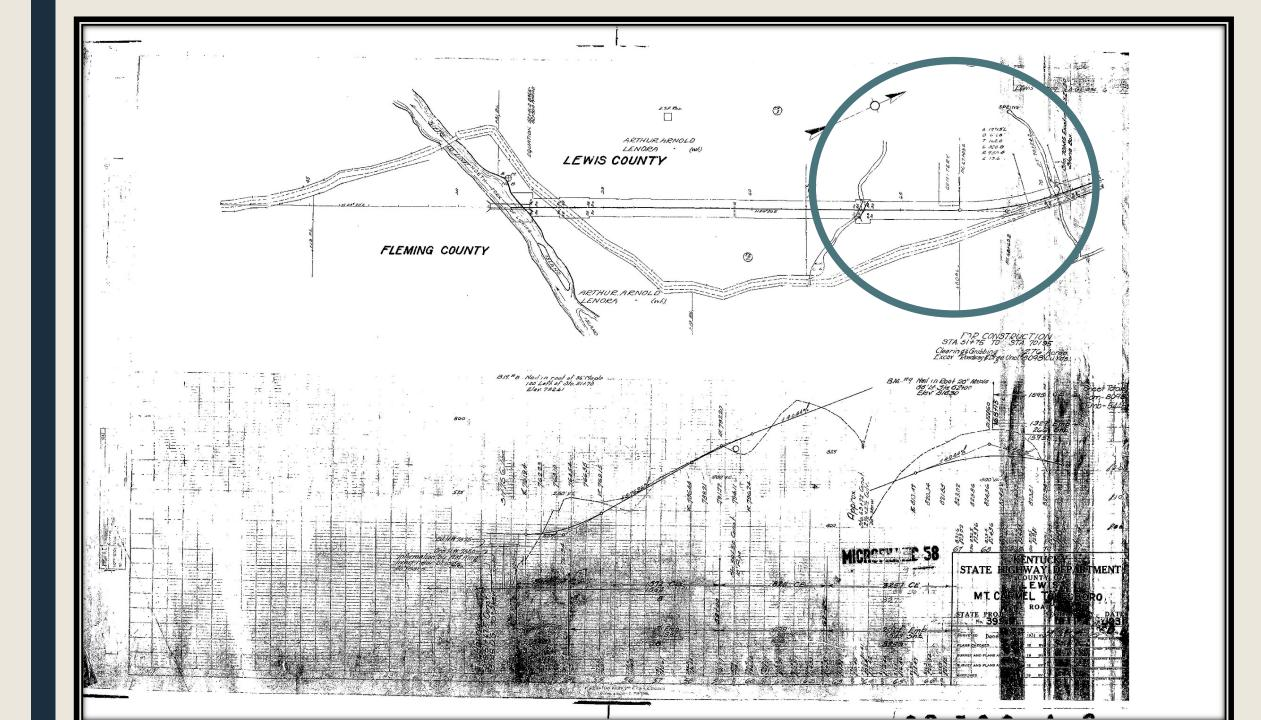
June 16, 1854

– the death
and interment
of Charles
Power

Peter Arnold and Peter A. Power along with 11 other individuals were interred within this cemetery during this general time-frame.

FAST FQRWARD 1934

97 years from the first known interment in what we refer to as the Arnold & Power Cemetery the cemetery is still shown on a set of plans from 1934




1962

Members of the Arnold family sold the property that contained the cemetery to the current property owners

A cemetery lost to time...

The only way we knew about the cemetery was by word of mouth.....

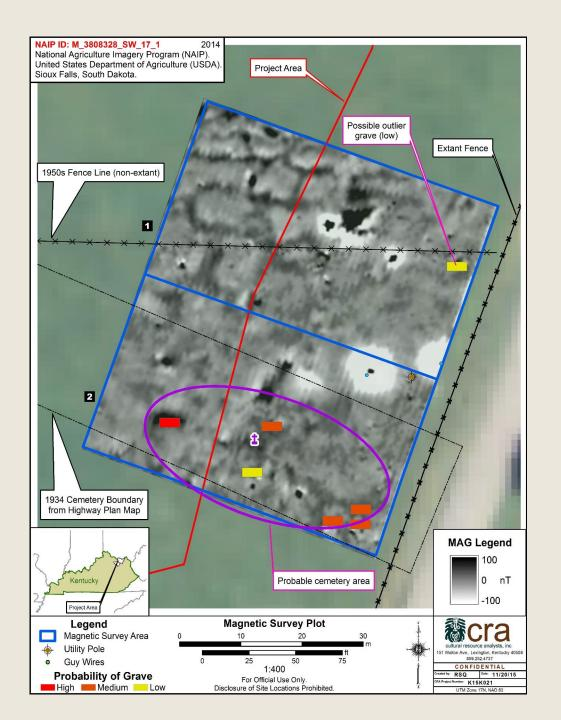


BY 2015 ON THE PL&G PLANS FOR 9-8507.00 THE CEMETERY WAS NO LONGER RECOGNIZED AS A CEMETERY



Archaeological Involvement...

■ March 28, 2016 - It was recommended by SHPO that the cemetery be avoided or archaeological excavation and relocation of the graves occur.



February 1, 2917

Monuments found...

Upon further investigation it was discovered that the previous property owner had moved the remaining monuments across the road prior to selling the property to the current owner.






















In order to preserve the monuments, they were stored at the D-9 office









June 5, 2018

Top soil removal begins



More monuments found...

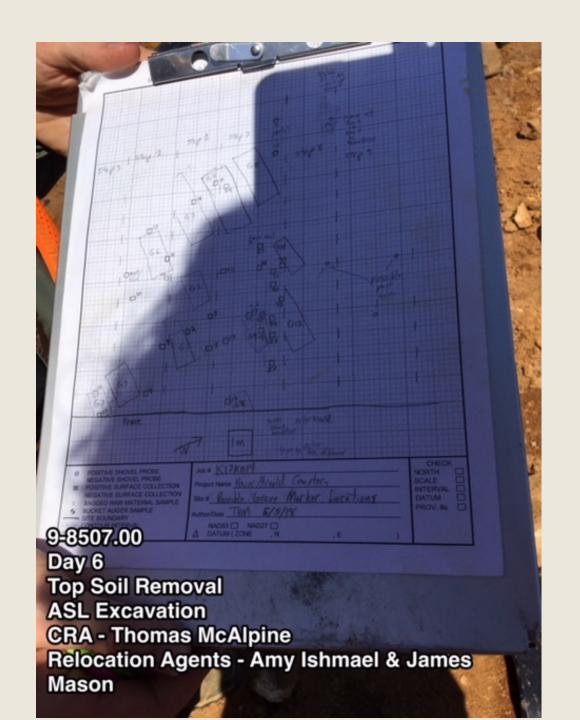
During the process of topsoil removal fragments of three more monuments were found as well as possible field stones.





June 15, 2018


On June 15th topsoil removal came to a close and what was thought to be 5-7 graves had become a possibility of 12.






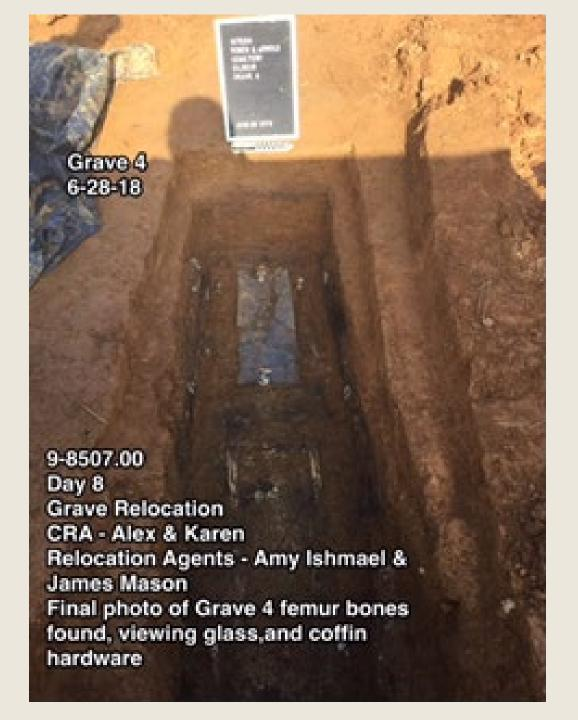
June 18, 2018

Archaeologists with CRA begin disinterment of the Arnold & Power Cemetery.












































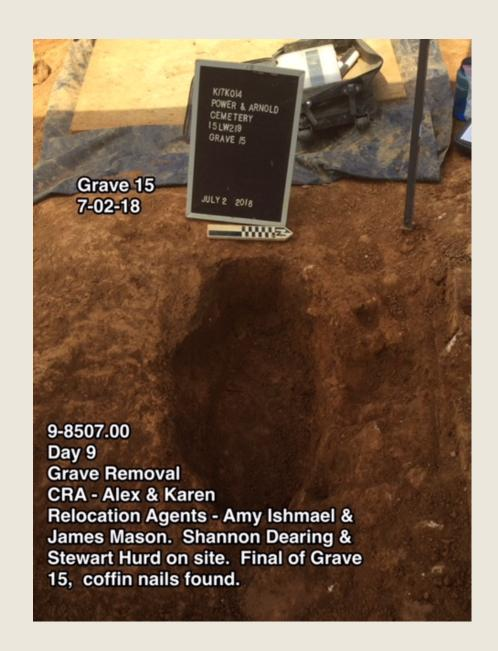



















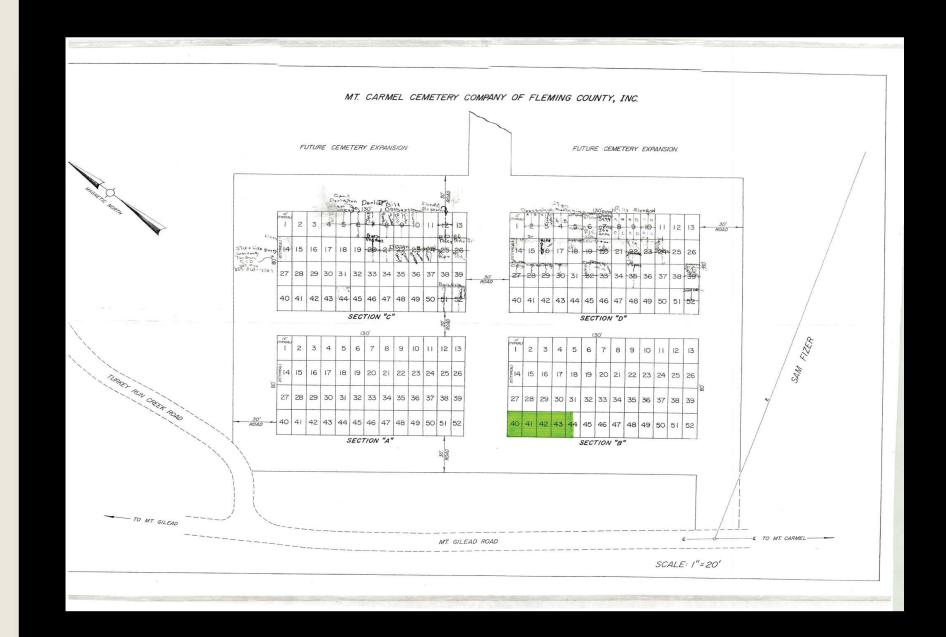






REINTERMENT Mt. Carmel Cemetery

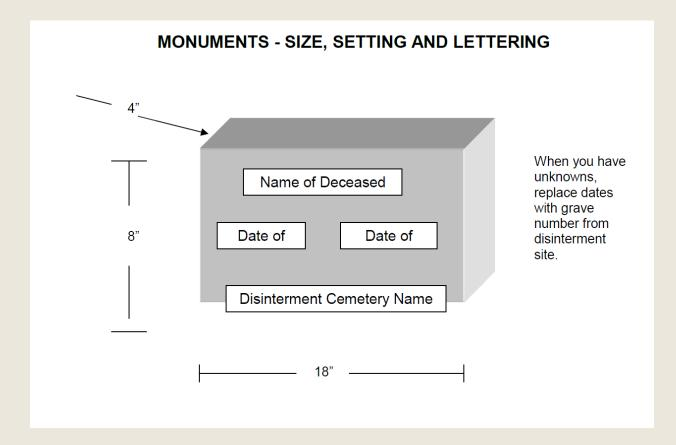




A new approach to Monument placement...

Rather than using the specified minimum requirement a central monument is being implemented.

Requirements as outlined in ROW - 1206



Advantages of Alternatives

\$6,375.00

Arnold and Power Quote

12" x 8" x 6" markers 17@ \$ 155.00 = 2,635.00

3'x4'x8" base & 1@ \$3,740.00 = 3,740.00

4'x1'2"x8" monument

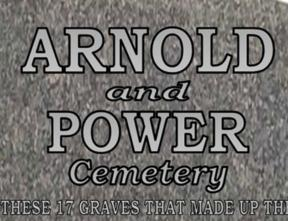
2019 Grave Relocation 6-202.00

State Specified Monuments <u>17@ \$450.00</u> =

<u>\$7,650.00</u>

MONUMENT INSCRIPTION

THESE 17 GRAVES THAT MADE UP THE ARNOLD AND POWER CEMETERY WERE RELOCATED FROM KY 57 IN LEWIS COUNTY APPROXIMATELY 1.2 MILES NORTH OF THE KY 344 AND KY 57 INTERSECTION. THROUGH THE DISCOVERY OF MONUMENT FRAGMENTS ONLY THE NAMES OF THE FOLLOWING ARE KNOWN: CHARLES POWER, JOSEPH POWER, MARY POWER, PETER POWER, NANCY ARNOLD AND PETER ARNOLD.



THESE 17 GRAVES THAT MADE UP THE
ARNOLD AND POWER CEMETERY WERE
RELOCATED FROM KY 57 IN LEWIS
COUNTY APPROXIMATELY 1.2 MILES
NORTH OF THE KY 344 AND KY 57
INTERSECTION. THROUGH THE DISCOVERY
OF MONUMENT FRAGMENTS ONLY THE
NAMES OF THE FOLLOWING ARE KNOWN:
CHARLES POWER, JOSEPH POWER,
MARY POWER, PETER POWER, NANCY
ARNOLD, AND PETER ARNOLD.

ARNOLD


and POWER

Cemetery

THESE I7 GRAVES THAT MADE UP THE ARNOLD AND POWER CEMETERY WERE RELOCATED FROM KY 57 IN LEWIS COUNTY APPROXIMATELY I.2 MILES NORTH OF THE KY 344 AND KY 57 INTERSECTION. THROUGH THE DISCOVERY OF MONUMENT FRAGMENTS ONLY THE NAMES OF THE FOLLOWING ARE KNOWN; CHARLES POWER, JOSEPH POWER, MARY POWER, PETER POWER, NANCY ARNOLD, AND PETER ARNOLD.

3' x 4' x 8"

4' x 1'2" x 8"



ARNOLD and POWER Cemetery

UNKNOWN



12" x 8" x 6"

UNKNOWN B

UNKNOWN

A SPECIAL THANK YOU TO Dan Davis – KYTC Alexandra Bybee - CRA Karen Taylor – CRA

Thomas McAlpine - CRA

AT IT'S BEST, PRESERVATION ENGAGES THE PAST IN A CONVERSATION WITH THE PRESENT OVER A MUTUAL CONCERN FOR THE FUTURE.

-WILLIAM MURTAGH